# WESTERN LANE DISTRICT 2019 ANNUAL OPERATIONS PLAN

# **WESTERN LANE DISTRICT** DRAFT 2019 ANNUAL OPERATIONS PLAN

# **OVERVIEW**

This overview describes the planned activities that Oregonians can expect to see on Oregon Department of Forestry (ODF) managed land located in Lane, Coos, Curry, and Douglas County, Oregon. The Western Lane ODF managed lands differs from other state forest districts in that it is smaller (36,737 acres) and the ownership pattern is fragmented into numerous small blocks. This 'fragmented' ownership pattern is common to most landowner types in the Western Lane District – both public and private. Managing forestland on smaller fragmented parcels can offer unique challenges, however there is still ample opportunity to provide a mixture of environmental, economic and social benefits to the citizens of Oregon.

The Western Lane Annual Operations Plan (AOP) is divided into five major categories: Integrated Forest Management, Planning Activities, Information Systems, Public Information and Education, Administration, and Appendices. Specific details for items in each of these categories are described using a combination of tables and written narratives. The intent of this overview is to briefly summarize some of the items identified in the five categories so that the reader can more efficiently review the proposed activities in the 2019 AOP.

ODF requested review and comments on our plan from others, including the Forest Trust Land Advisory Committee (representing the counties that deeded land to ODF), Oregon Department of Fish and Wildlife, the US Fish and Wildlife Service, motorized and non-motorized recreation users, hunters, fishermen, and wildlife advocates, as well as Oregonians in general.

#### A short summary of activities planned for the coming year:

- Conducting vegetation management activities on approximately 396 acres.
- Planting 175,000 seedlings on approximately 396 acres.
- Continuing 'early detection, rapid response' strategy for invasive species control.
- Proposing to harvest 14.1 MMBF on 327 acres with an estimated net revenue of \$7,859,275 in the Veneta unit.
- Proposing to harvest 0.7 MMBF on 26 acres with an estimated net revenue of \$211,600 in the Coos unit.
- Constructing 1.4 miles of new road, and improving 4.6 mile of existing road.
- Providing personal firewood cutting opportunities to the members of the surrounding community.
- Conducting approximately 105 marbled murrelet survey visits.
- Conducting monitoring surveys on 12 northern spotted owl sites.
- Conducting operational and/or spot check spotted owl surveys on approximately 23 timber sales.
- Protecting and improving stream habitat through the application of FMP riparian strategies, potential placement of in-stream large woody debris, and coordinating with local watershed councils.
- Improving or developing wildlife habitat by creating snags, retaining green trees in clearcut areas, and leaving down wood.
- Planning for and preparing for the 2020 AOP.

# Table of Contents

0\	VERVIEW	2
IN	TRODUCTION	5
IN	TEGRATED FOREST MANAGEMENT	6
	Timber Harvest Operations	6
	Overview of Timber Harvest Operations	6
	Structural Habitat Components	7
	Summary of Timber Harvest Operations by Basin	7
	Forest Roads Management	10
	Overview	10
	Road Construction	10
	Road Improvement	10
	Road Access Management	10
	Road Maintenance	11
	Management of Rock Source/Supply	11
	Land Surveying	11
	Young Stand Management	11
	Site Preparation	11
	Seedlings / Nurseries	12
	Planting	12
	Vegetation Management	12
	Tree Protection	13
	Pre-commercial Thinning	13
	Pruning	13
	Invasive Species	13
	Roadside Spraying	13
	Stocking Surveys	13

Recreation Management	14
Overview of Recreation Management	14
Facilities (Campgrounds, View Points, Trail Heads, etc.)	14
Trails	14
Other Integrated Forest Management Projects	15
Aquatic Habitat Improvement	15
Land Exchange	15
Firewood Cutting Program	15
Non-Timber Forest Products	16
Planning	
Stand Level Inventory and Other Vegetation Inventories	17
Fish and Wildlife Surveys	17
Research and Monitoring	
Other Planning Operations	
Merging with the Coos District	Error! Bookmark not defined.
Public Information and Education	
Administration	
District Organization	19
APPENDIXES	

# WESTERN LANE DISTRICT

# DRAFT 2019 ANNUAL OPERATIONS PLAN

### **INTRODUCTION**

This annual operations plan (AOP) covers the State Forest Land managed by the Western Lane District for Fiscal Year 2019 (FY19), which begins July 1, 2018 and ends June 30, 2019. It is important to note that on July 1, 2017, the Coos District became the Coos Unit of the Western Lane District, headquartered in Veneta, Oregon. On this date the State Forests Unit on the Western Lane District took over planning and on the ground activities for the remaining acres of ODF managed land located in the new Coos Unit (~11,096 acres). This document describes the activities and projects undertaken by the district during FY19. All activities are planned to be in alignment with the goals, strategies, and objectives of the NW Oregon Forest Management Plan (NWFMP), the Elliott State Forest Management Plan (EFMP), the Western Lane District Implementation Plan (WLIP), and the Coos Implementation Plan (CIP). Refer to the IP's for more specific information on the harvest ranges, history, physical characteristics, and other resource information on the district.

This AOP is divided into five major categories: Integrated Forest Management, Planning and Information Systems, Public Information and Education, Administration, and Appendices.

The proposed harvest operations are planned to be auctioned for sale after the AOP is approved which is expected to occur prior to July 1<sup>st</sup>, 2018. Some of the actual on-the-ground operations will likely not occur during FY19 due to the time lag associated with contract duration, which could be one to three years after auction. In contrast, reforestation, young stand management, recreation management, and planning activities will be carried out during the FY19 time period.

This draft AOP underwent a 45-day public comment period. The District Forester considered the comments received during this period and send back responses as appropriate.

The accomplishments of forest management activities that occurred under previous AOPs can be found in several reports, including the "State Forester's Annual Report for the Association of Oregon Counties, the "Common School Forest Lands Annual Report", and the individual district annual reports (these reports also cover the accomplishments of the Fire Protection and Private Forests Programs). These reports are available through the local district office or through the internet at: <a href="http://www.oregon.gov/ODF/Pages/Reports.aspx">http://www.oregon.gov/ODF/Pages/Reports.aspx</a>

# **INTEGRATED FOREST MANAGEMENT**

#### **Timber Harvest Operations**

#### **Overview of Timber Harvest Operations**

The FY19 harvest operations are estimated to generate gross revenues of approximately \$8,131,757 and net revenues of \$7,859,275 in the Veneta Unit. The FY19 harvest operations are estimated to generate gross revenues of approximately \$236,500 and net revenues of \$211,600 in the Coos Unit. It is estimated that active management will result in producing approximately 14.1 million board feet of volume in Veneta Unit and 0.7 million board feet of volume in Coos Unit. In addition to the above revenue and volume, some sales are expected to have pulp removed from sale areas. The amount and value of pulp is difficult to predict during the planning process but will likely occur in areas of regeneration harvest on steep slopes and whole tree yarding systems. This material also has potential for use in biomass operations or to be made available for personal firewood.

All of the Primary and Alternate harvest operations and many of the other forest management activities have been reviewed by ODF's wildlife biologists, aquatic specialist, geotechnical engineers, road engineer, and operations coordinator, as well as fish and wildlife biologists from the Oregon Department of Fish and Wildlife. Information on operations that occur within the provincial circle of northern spotted owl has been provided to the US Fish and Wildlife Service. Occasionally, operations may contain a resource or activity where review with another state agency, such as the Department of Agriculture or the Department of State Lands, is warranted. Written comments from the external resource specialists and the resolution of those comments can be found in Appendix D.

Some smaller additional operations targeting infrastructure maintenance will also produce timber volume during the 2019 fiscal year. These small operations are not included as part of the AOP because they affect a very small area, produce little volume or revenue, and do not require significant effort to develop and execute. For example, in the past we have auctioned salvage sales for small quantities of blown down timber located in an area with reasonable operational access. Other examples may include small low value areas where an opportunity to harvest presents itself due to active adjacent harvest, or the removal of hazard trees next to neighboring residences or public roads. An additional example may include minor road improvement/construction projects needed to protect infrastructure or to take advantage of cost savings associated with equipment operating nearby. The timber sales associated with these types of projects will be less than \$100,000 in value and comply with all policies and FMP's.

Be aware that only limited reconnaissance has been conducted on the proposed FY 2019 sales and that boundaries, volumes, and prescriptions may be modified as field work progresses. Plus, winter storms may cause blowdown that will need to be salvaged in lieu of preparing some of the operations listed.

#### **Structural Habitat Components**

Structural habitat components such as green trees, snags and down woody debris (DWD) are described in Chapter 4 of the NW FMP and Chapter 5 of the E FMP and may be considered for all harvest prescriptions; however, the emphasis will be placed on regeneration harvest.

The green tree retention target for regeneration harvest units in the NW FMP is five trees per acre and 2-4 trees per acre in the E FMP. Green tree arrangements for this AOP include; scattered individual trees, clumps of trees, and trees concentrated in and adjacent to riparian management areas.

The FMP strategy for hard snags is to manage for at least two per acre on average across the landscape for the NW FMP and 3 snags per acre for the E FMP. The need for snag creation for regeneration sales is evaluated on a sale by sale basis.

The FMP strategy for Down Woody Debris is to retain an average of 600 to 900 cubic feet of hard conifer logs (class 1 & 2) per acre during regeneration harvest for both the NW FMP and the E FMP.

Opportunities for natural recruitment of snags and DWD is created by laminated root rot disease (Phellinus weirii). In severe cases of root rot, we attempt to retard the spread of the disease by cutting out the infected trees. In other cases we do not cut out the infected trees. This allows the disease to spread at a rate of approximately one foot per year, slowly adding snags and DWD to the stand. Whether laminated root rot is treated or untreated, we know from experience that additional trees will be infected by the disease, creating snags and eventually DWD.

Within a given annual operations plan, snags and DWD may be retained at higher levels in some units and at lower levels in other units, with the intent of achieving the landscape targets outlined in each of the Forest Management Plan strategies. Post-harvest DWD results can be attributed to natural recruitment from green tree retention, residual logging slash, and tree topping.

In order to protect water quality during active operations, a variety of methods will be used to prevent sediment from entering live streams. These methods include (but are not limited to) maintaining culverts and other road drainage structures, using sediment control devices in road ditches when necessary, and seasonal restrictions on logging and hauling operations. Culvert installment and replacement in live streams will be conducted between July 1 and Aug. 31. Operations outside of this period will be reviewed by ODF staff specialists and/or ODFW. Riparian management areas result in leave trees adjacent to the stream which protect stream temperature, provide nutrients, protect stream banks, and eventually provide wood to improve fish habitat.

#### Summary of Timber Harvest Operations by Basin

Please note that all managed lands in the Veneta Unit are considered one basin and all managed land in the Coos Unit is considered one basin. The Veneta and Coos Units are each considered separate basins.

Management Basin	Partial Cut	Clearcut
Western Lane	0	327
Coos	0	26

Table 2. Summary of Timber Harvest Operations in each Management Basin. All values are in net acres.

- <u>Cedar Creek A (Primary Sale Veneta Unit)</u>: One unit totaling 20 net acres of modified clearcut in a 77 year old Douglas-fir stand. Six trees per acre will be retained to provide future snags, downed wood, and structure. Trees will be left in the riparian areas and adjacent to the unit. About 0.6 miles of rocked spur will be improved to provide better all weather access. The entire sale is in an area designated as desired future condition 'General'.
- <u>Haynes Way (Primary Sale Veneta Unit)</u>: Three units totaling 121 net acres of modified clearcut in 71-86 year old Douglas-fir stands. Six trees per acre will be retained to provide future snags, downed wood, and structure. Trees will be left in the riparian areas and scattered within the unit. About 0.1 miles of rocked spur will be improved to provide better all weather access. The entire sale is in an area designated as desired future condition 'General'.
- <u>Iron Mountain (Primary Sale Veneta Unit)</u>: One unit totaling 78 net acres of modified clearcut in 81 year old Douglas-fir stand. Six trees per acre will be retained to provide future snags, downed wood, and structure. Trees will be left in the riparian areas and scattered in the unit. About 1.0 miles of rocked spur will be constructed and 0.3 miles of road improved to access the sale area. An additional 2 acres outside the sale will be harvested to construct the proposed road. The entire sale is in an area designated as desired future condition 'General'.
- <u>Iron Nelson (Primary Sale Veneta Unit)</u>: One unit totaling 106 net acres of modified clearcut in 79 year old Douglas-fir stand that was partial cut about 20 years ago. Six trees per acre will be retained to provide future snags, downed wood, and structure. Trees will be left in the riparian areas and scattered in the unit. About 1.6 miles of road will be improved to better access the sale area. The entire sale is in an area designated as desired future condition 'General'.
- <u>Ten Points South (Primary Sale –Coos Unit)</u>: One unit totaling 26 net acres of modified clearcut in 47 year old Douglas-fir stand. Two to four trees per acre will be retained to provide future snags, downed wood, and structure. Trees will be left in the riparian areas and green tree areas. About 2.0 miles of road will be improved to better access the sale area.
- <u>By Gally (Alternate Sale Veneta Unit)</u>: One unit totaling 89 net acres of modified clearcut in 76 year old Douglas-fir stand that was partial cut approximately 20 years ago. Six trees per acre will be retained to provide future snags, downed wood, and structure. Trees will be left in the riparian areas and scattered in clumps or individually within the unit. About 0.2 miles of road will be improved to provide better all-weather access for the sale area. The entire sale is in an area designated as desired future condition 'General'.

- <u>Cram Cleanup (Alternate Sale Veneta Unit)</u>: One unit totaling 40 net acres of modified clearcut in 90 year old Douglas-fir stand that was partial cut in 2003. Six trees per acre will be retained to provide future snags, downed wood, and structure. Trees will be left in the riparian areas and scattered in clumps or individually within the unit. About 0.1 miles of rocked spur will be improved to provide better all weather access. The entire sale is in an area designated as desired future condition 'General'.
- <u>East Greenleaf (Alternate Sale Veneta Unit)</u>: Two unit totaling 183 net acres of modified clearcut in 77 year old mixed Douglas-fir and western hemlock stands that was partial cut approximately 15 years ago. Six trees per acre will be retained to provide future snags, downed wood, and structure. Trees will be left in and along the riparian areas. About 4.6 miles of road will be improved to provide better all-weather access for the sale area. The entire sale is in an area designated as desired future condition 'General'.
- <u>GM Thin (Alternate Sale Veneta Unit)</u>: One unit totaling 142 net acres of a moderate thinning in 44 year old Douglas-fir. Thinning will be "from below" where the objective is to capture mortality and improve future stand growth. Approximately 0.4 miles of road will constructed and 0.3 miles will be improved to better access the sale area. The entire sale is in an area designated as desired future condition 'General'.
- <u>Milk Creek (Alternate Sale Veneta Unit)</u>: One unit totaling 95 net acres of modified clearcut in 88-95 year old Douglas-fir stands. Six trees per acre will be retained to provide future snags, downed wood, and structure. Trees will be left in the riparian areas and scattered in the unit. About 1.4 miles of rocked spur will be constructed and 0.8 miles of road improved to access the sale area. An additional 2 acres outside the sale will be harvested to construct the proposed road. The entire sale is in an area designated as desired future condition 'General'.
- <u>Pontius Creek (Alternate Sale Veneta Unit)</u>: One unit totaling 88 net acres of modified clearcut in 71-80 year old Douglas-fir stand. Six trees per acre will be retained to provide future snags, downed wood, and structure. Trees will be left in the riparian areas and in green tree areas. About 1.2 miles of rocked spur will be constructed to provide all-weather access for the sale area. In addition 2.0 miles of road will be improved to support winter haul. The entire sale is in an area designated as desired future condition 'General'.
- <u>Roughage Final (Alternate Sale Veneta Unit)</u>: One unit totaling 75 net acres of modified clearcut in 86 year old Douglas-fir stand. Stand was thinned 25 years ago. Six trees per acre will be retained to provide future snags, downed wood, and structure. Trees will be left in retention areas, in or adjacent to the riparian areas, and scattered in the unit. About 0.8 miles of road will be improved to provide winter access. The entire sale is in an area designated as desired future condition 'General'.

#### Forest Roads Management

#### **Overview**

The Forest Roads Manual 2000 describes the vision, guiding principles and practices for road construction and maintenance on ODF managed forest land. This AOP describes five categories of road management activities: Construction, improvement, closure/vacation, maintenance, and rock pit development.

Western Lane roads are designed and used to conduct forest management activities. The public should exercise care when driving these roads for other purposes.

Refer to Summary Table A – 3 for the Forest Roads Summary for the 2019 AOP.

#### **Road Construction**

Only limited reconnaissance has been conducted on the proposed FY 2019 sales. Locations and costs may change as field work progresses.

Approximately 1.0 miles of road will be constructed. The estimated cost for the newly constructed roads for each sale is shown in Appendix A. These spurs will be located primarily on ridge tops in stable locations away from streams.

• <u>Iron Mountain:</u> 1.0 miles

#### **Road Improvement**

This AOP proposes to improve approximately 4.6 miles of road. The estimated costs associated with the proposed improvement activities are shown in Appendix A. Improvement activities will usually consist of re-surfacing and drainage improvement.

- <u>Cedar Creek A:</u> 0.6 miles
- <u>Haynes Way:</u> 0.1 miles
- <u>Iron Mountain:</u> 0.25 miles
- <u>Iron Nelson:</u> 1.6 miles
- <u>Ten Points South:</u> 2.0 miles

#### **Road Access Management**

Rocked roads are not normally vacated since we want to keep these roads open for forest management purposes, fire protection, and public recreation. Most ODF-controlled roads are ridgetop with little potential for sediment to enter streams.

The Cedar Creek A, Iron Mountain, Iron Nelson timber sales will require a temporary road use agreement for the use of existing haul routes. The Haynes Way and Ten Points South timber sale access route will utilize permanent easements. Some permanent easements or reciprocal agreements may require separate License Agreements that identify maintenance responsibilities and their associated costs.

ODF controlled roads are usually kept open for public use. However, we retain the option of gating if vandalism, neighbor concerns, or excessive road damage from public use becomes a problem in particular areas.

#### **Road Maintenance**

Roads will be maintained as necessary to protect water quality and the road system asset value. Road maintenance is accomplished by timber sale purchasers, through R/W agreements, and by contracting road maintenance. In addition, small amounts of roadside herbicide applications are done by District personnel or private contractors. The District does not own heavy equipment such as graders, dozers, or backhoes.

On roads not being actively used for timber hauling, the District practices a low level of maintenance by maintaining drainage and keeping encroaching vegetation in check. This keeps roads open in order to conduct forest management activities and maintains access for fire protection. No attempt is made to maintain smooth running surfaces. In some instances, rather than incurring the expense of continuously pulling ditches, drive-thru waterbars are combined with outsloping to minimize surface erosion caused by water running down wheel tracks caused by public use.

During periodic road inspections and in the course of normal forestry work we look for areas with potential sidecast failures. If found, fixing these areas will be done as part of timber sale contracts or more immediately as separate road maintenance contracts, depending upon the recommendation of the Area geotechnical engineer.

#### Management of Rock Source/Supply

All rock will be acquired through commercial sources.

#### Land Surveying

All land surveying for standard sales will be completed before the sales are auctioned. We are planning on surveying approximately 2.0 miles of property line.

#### Young Stand Management

Refer to Summary Table A – 4 to review the Reforestation and Young Stand Management Summary for the 2019 AOP.

#### **Site Preparation**

Site preparation consists of creating planting spots and/or reducing brush cover to allow planted seedlings and natural seedlings to become established. Site preparation may include slash burning, slash and brush piling, or herbicide treatment. Vine maple, bigleaf maple, salal, and salmonberry are the primary competing species in most areas. Each completed unit will be evaluated for site preparation needs. At this time we are proposing the following site preparation activities:

Approximately 396 acres may be ground sprayed for site preparation purposes. These acres are located in the Barber North, Wildcat, Hakki Headwaters, Bierce Creek, and Skinny Bear timber

sales. Slash burning or piling may also occur in areas where feasible. Estimated costs associated with site preparation are shown in Appendix A.

#### Seedlings / Nurseries

The district is under contract with the Washington Department of Natural Resources (WDNR) and two different private companies to grow approximately 175,000 Douglas-fir seedlings for outplant in the 2019 planting season. The WDNR Webster nursery in Olympia, WA is growing the majority of these seedlings whereas the Lewis River Nursery in Woodland, WA and the IFA nursery in Elkton, OR are growing the remainder. All of the stock currently being grown are bareroot 1+1's.

In addition to the seedlings being grown for 2019 outplant, the district is under contract to grow 215,000 seedlings for outplant in 2020. These are all bareroot seedlings that will be transplanted in 2018.

#### Planting

Tree planting operations are conducted for various reasons. These include meeting Forest Practices Laws and quickly establishing a new stand of trees after timber harvesting. Units are planted primarily with Douglas-fir, which is the dominant naturally occurring species in the area. However, other conifer species are planted in order to provide diversity in the unit and across the landscape. Minor species planted usually consists of western hemlock and western red cedar. Approximately 415 trees per acre will be planted. About 396 acres of initial planting is anticipated. Estimated costs associated with initial planting are shown in Appendix A.

Interplanting is used to raise stocking in young plantations that are below acceptable levels, to a minimum of 300 trees per acre. Surveys are conducted one and two years after initial planting to determine interplanting needs. Where necessary, interplanting is done the following winter. During the spring and fall of 2018 surveys will be conducted to determine interplanting needs for the 2019 planting season. There are no acres currently planned for interplanting, but it is likely that we will conduct interplant operations based on stocking survey results.

#### **Vegetation Management**

In some cases, a few years after plantation establishment, competing vegetation threatens the survival of planted seedlings. Competing vegetation is usually salmonberry and vine maple. Excess red alder and/or bigleaf maple may also need to be controlled.

About 310 acres of modified clearcuts may be release sprayed in order to reduce the amount of competition between the existing brush and the seedlings. An evaluation for hack and spray treatment will occur during the summer of 2018. This evaluation may lead to some units receiving a hack and spray treatment in order to control competing vine maple and big leaf maple. Estimated costs associated with vegetation management (i.e. release treatments) are shown in Appendix A.

#### **Tree Protection**

Planted conifer is sometimes clipped off by mountain beavers. In other areas deer or elk may bite off the tips. Occasionally the District may encase seedlings in plastic mesh tubes for protection. About 190 acres of trapping for mountain beavers is planned.

#### **Pre-commercial Thinning**

The district is not planning to precommercially thin (PCT) this fiscal year. There may be limited opportunities for PCT operations if funding became available through increased revenue or grant funds. A detailed review of PCT candidates will take place if funding becomes available. It is estimated that even if there was adequate funding, the Western Lane District would PCT less than 100 acres.

#### Pruning

No pruning activities are planned for this AOP

#### **Invasive Species**

Various noxious weed species such as tansy, scotch broom, false brome, knapweed, Himalayan and evergreen blackberry, and thistles are known to exist on the district. Most of these weeds are found along roads where they were brought in on vehicles or gravel. The district roadside spray program helps control the spread of some of these species, specifically scotch broom and blackberry. Equipment washing will be required in all timber sale contracts, which also helps control the spread of invasive species. In addition, the district will continue to employ an early detection and rapid response strategy for most noxious weeds.

District personnel will control detected invasive species by targeted herbicide application during the season in which chemical treatment is most effective for the specific species. Priority will be placed on treating weeds in areas adjacent to recent clearcut harvest units or young plantations, where invasives would have the most negative impact by competing with planted seedlings. In other areas, priority will be given to the areas of the most severe infestation first, and treatment will cover as much area as workload and personnel time allow during the appropriate treatment season.

#### **Roadside Spraying**

The district plans to control roadside vegetation using herbicide this year. District personnel will perform the work using district equipment as time allows. A private contractor may be hired if district personnel are needed on other projects. The total amount of miles treated will depend on workload, personnel availability and contractor availability, but is expected to be between 15 and 20 miles.

#### **Stocking Surveys**

District personnel will conduct stocking surveys on young plantations. This work consists of two types of surveys. "Formal surveys" use a regular grid of plots, typically at one per acre across a unit. "Walk through" surveys may include plots on a grid, plots located as determined necessary by district personnel, or observation alone.

The district currently relies on formal surveys to determine survival in a plantation at the end of summer/early fall immediately following planting. This method has allowed district personnel to determine the location of interplant needs within a unit as soon as possible.

The "walk through" survey method is currently used in plantations that are 4-5 years old as means of confirming "free-to-grow" status. These have typically been done in late summer also, but may be done at other times throughout the year. The district currently plans on continuing to use the two survey methods as they are currently implemented.

#### **Recreation Management**

#### **Overview of Recreation Management**

ODF-managed land in the Veneta Unit is scattered and not adjacent to areas of high recreational interest. However, State land in the Veneta Unit has a low level of hunting, backroad driving, and personal firewood cutting. Our timber sale activities increase forage for big game and grouse, increase firewood opportunities, and our road building improves recreational access.

ODF-managed land in the Coos Unit is similar to the Veneta Unit in that is scattered. However, the majority of the managed land in the Coos Unit is adjacent to the Elliott State Forest which does have a moderate level of recreational use that includes; hunting, fishing, backroad driving, hiking, etc.

#### Facilities (Campgrounds, View Points, Trail Heads, etc.)

Currently, there are only two developed recreational facilities on the Coos Unit and no developed recreational facilities on the Veneta Unit. The two facilities on the Coos Unit include the Millicoma Interpretive Center (MIC) and Camp Chinook. The MIC is a fish hatchery and educational outreach facility on the West Fork Millicoma River operated by the ODFW. Salmonids, including chinook, steelhead, and Coho salmon, are spawned, reared, and acclimated at this facility to support fishery programs. The center also provides a hands-on approach to learn about the salmon life cycle to schools and groups who visit the facility. A short forest trail is associated with MIC for use by visitors.

Camp Chinook – adjacent to MIC – is operated by the Boy Scouts of America (BSA) who have received a permit to manage and improve the existing site. BSA has proposed improvements to the existing lodge and Adirondack style shelters. BSA has also proposed additional Adirondack style shelters, a covered gathering place, and road improvements. Improvements may take place in FY2019.

#### Trails

No recognized trails exist on ODF managed land in Western Lane District.

#### Other Integrated Forest Management Projects

#### **Aquatic Habitat Improvement**

Several strategies, described in the Forest Management Plans dictate protection measures designed to protect, maintain, and restore aquatic and riparian functions. These strategies are employed during harvest activities and include but are not limited to, leaving trees adjacent to streams to protect stream temperature, provide nutrients, protect stream banks, and eventually provide wood to improve fish habitat.

No specific improvement projects are proposed in the AOP. However, some district staff may collaborate with local watershed councils on fish habitat improvement projects located on land not managed by ODF, but benefit native fish populations in the region.

#### Land Exchange

There are no land exchanges planned at this time. In addition, there are no known Department of State Lands (aka Common School Land) parcel sales or desertification of lands managed in the Western Lane District. It should be known though, that DSL land sales are decisions made by DSL, not ODF and said parcel sales may occur within the planning timeline of this AOP. Therefore, a DSL parcel sale may occur within FY 2019 without being identified in this AOP.

At this time the district does not have an approved land exchange plan. District personnel may commence the preparation of a land exchange plan should time allow.

#### **Firewood Cutting Program**

Purpose:

The primary objective of the District Firewood Cutting Program is to provide a source of firewood from State Forests to the public for personal use and secondarily to reduce fuel hazards, protect crop trees, improve visibility along roads, and provide a recreational opportunity. The District's Firewood Cutting Program is tied to the completion of timber sales. Timber sale contracts require any non-merchantable wood or cull material that has been yarded to the landing and is suitable for firewood to be placed in a pile. Purchasers of timber sales are using more of the branches and materials left after trees are harvested, so opportunities for personal firewood cutting may be limited. In addition, many of the completed timber sales are located in areas that do not have public access, which also reduces firewood availability.

State Forests are managed for multiple benefits; snags, downed wood and stumps are important habitat components under our Forest Management Plans. Any individual gathering firewood on State Forests land should follow the permit instructions, consult the permit maps and personnel at their local ODF office to ensure they remain on State Forests land. Property lines are frequently unmarked and any permission obtained from ODF to gather firewood is only valid on State Forests land. Harvesting firewood without the landowner's permission is trespass.

Firewood is a high-risk vector for wood-boring insects, such as emerald ash borer and Asian longhorned beetle, two species responsible for widespread defoliation of forests in Midwest and Eastern states. The Oregon Invasive Weed Council and ODF encourage people to obtain their firewood in a place as close as possible to the place where it will be burned. Recreationists have a role in protecting the forests by not moving firewood great distances.

The district rules for firewood cutting and the process for obtaining firewood cutting permits is described below.

#### When:

The public will be notified of firewood cutting permits by posting notices at the district office, in the field and/or at nearby public areas such as bulletin boards at local markets. Notices may also be posted on the ODF's external website

(http://www.oregon.gov/ODF/Working/Pages/Firewood.aspx). Permits will only be issued during the months outside the fire season. Fire season is generally from July 1st through October 15th. The availability and duration of each permit will be determined by the Assistant District Forester on a case by case basis. Items considered may include, but are not limited to: access, quantity of firewood, management goals, resource and infrastructure protection, and workload management.

#### Who:

A limited number of personal firewood cutting permits will be issued to the public, on a first come-first served basis. The permit is valid for two chords and shall not be transferred to another party and shall not be used to sell firewood to another party. Oregon Department of Forestry does not guarantee the quality or availability of wood when issuing firewood cutting permits. Exceptions to the two cord limit may be made for non-profit organizations, with prior district authorization.

#### Where:

Designated firewood cutting areas will be marked on the permit map, which excludes active and sold timber sales, recreation sites, and planned operations. There is no guarantee that units or travel routes will be posted in the field.

How:

Enforcement of firewood cutting permits will be accomplished by law enforcement officers and following the Firewood Cutting Guidance described in 12.2.G1.2.2. Additional firewood cutting permit requirements and guidelines may be provided with the permit.

#### **Non-Timber Forest Products**

Western Lane does not currently issue permits for non-timber forest products due to the small parcel size and scattered ownership pattern.

### Planning

Below are the significant district-level planning projects currently scheduled for FY 2019.

#### Stand Level Inventory and Other Vegetation Inventories

Stand level inventory (SLI) efforts may take place on the district during the 2019 fiscal year. These efforts may be accomplished using the combined efforts of contracts administered by Salem staff and in-house work conducted by district personnel.

#### Fish and Wildlife Surveys

Western Lane District has a very active spotted owl and marbled murrelet survey program. All survey results are reviewed by an ODFW representative.

We typically survey 15 to 25 current and potential sale areas each year for spotted owls under ODF contracts or in cooperation with federal agencies. In addition, Northern Spotted Owl activity centers that affect State land are monitored.

Marbled murrelet surveys are conducted annually on about 5 potential sale areas.

The District will conduct physical surveys for unknown streams. Forest Practices data and personal knowledge are also used for sale planning.

Operation*	Survey Years <sup>1</sup>	BA <sup>2</sup> Required	Special Considerations
Cedar Creek	16-17	No	
Haynes Way	16-17	No	In safe harbor agreement area
Iron Mountain	16-17	No	In safe harbor agreement area
Iron Nelson	16-17	No	In safe harbor agreement area
Ten Points South	N/A	No	Non Habitat
By Gally	16-18	Yes	
Cram Cleanup	15-17	No	
East Greenleaf	17-18	No	In safe harbor agreement area
GM Thin	15-17	No	Non Habitat
Milk Creek	15-17	No	
Pontius Creek	17-18	No	In safe harbor agreement area
Roughage Final	17-18	No	In safe harbor agreement area

Table 3. Summary of Surveys for Northern Spotted Owls

\* Indicates operations surveyed using the Density Survey Protocols

<sup>1</sup>Years that surveys have been completed or are planned.

<sup>2</sup>A Biologic Assessment is required for this operation due to the presence of NSO or MM in the vicinity of the operation.

Operation	Survey Years <sup>1</sup>	BA <sup>2</sup> Required	Special Considerations
Cedar Creek A	15 & 16	No	
Haynes Way	15 & 16	No	
Iron Mountain	16&17	No	
Iron Nelson	N/A	No	No surveys required
Ten Points South	N/A	No	No surveys required
By Gally	N/A	No	No surveys required
Cram Cleanup	15&16	No	
East Greenleaf	17 & 18	No	

Table 1. Summary of Surveys for Marbled Murrelets

GM Thin	13 & 14	No	
Milk Creek	N/A	No	No surveys required
Pontius Creek	17 & 18	No	
Roughage Final	17 & 18	No	
477	1 . 1		

<sup>1</sup>Years that surveys have been completed or are planned.

<sup>2</sup>A Biologic Assessment is required for this operation due to the presence of NSO or MM in the vicinity of the operation

#### **Research and Monitoring**

No Research or Monitoring is planned to be conduction by the district for the 2019 AOP.

#### **Other Planning Operations**

Preparing the 2020 Annual Operations Plan. Preparation efforts include reconnoitering operations, developing pre-operation reports, and preparing T&E surveys.

The district may commence the preparation of a land exchange plan. The development of a land exchange plan will be determined by the availability of staff.

## **Public Information and Education**

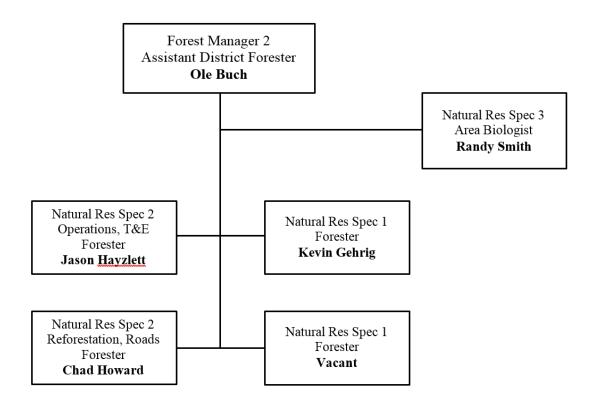
Public information and involvement will include public review and comments on the 2019 AOP. In addition, informal public review and comment on all district State Forests management activities on an ongoing basis is expected and welcomed.

### **Administration**

There are six full time positions in the Western Lane District State Forests Unit. These positions include; one Assistant District Forester, one Natural Resource Specialist 3, two Natural Resources Specialist 2's, and two Natural Resource Specialist 1's). The NRS 3 is based out of Coos Bay and provides biological expertise to the Southern Oregon Area. The Unit Manager, two NRS2's, and two NRS1's perform all the tasks normally handled by engineering, marketing, reforestation/young stand management, GIS, T&E, and planning specialists in the larger districts.

The State Forests budget partially funds the District Forester, Office Manager and Receptionist.

#### **District Organization**



## **APPENDIXES**

#### A. Summary Tables

- a. Harvest Operations Financial Summary
- b. Harvest Operations Forest Resource Summary
- C. Forest Road Management Summary
- d. Reforestation and Young Stand Management Summary
- e. Recreation Management Summary

#### B. Map Section

a. Harvest Operations Vicinity Map

#### C. Consultations with Other State Agencies

This appendix summarizes the results of consultations with the Oregon Department of Fish and Wildlife and other agencies, as appropriate. This appendix contains any written comments that we received from state agencies.

#### D. Public Involvement

This appendix describes the results of the public involvement process of this AOP and will be added prior to its approval.

#### E. Pre-Operations Reports

Pre-Operations Reports are available from the district upon request.

#### TIMBER HARVEST OPERATIONS - FINANCIAL SUMMARY

District:	Westerr	۱ Lane (۱	/eneta Unit)	)		al Year:	2019		Date:	02/08/2018		
	Fun	d %	,	Sale	Net A	cres	Vo	lume (MN	/IBF)		Value	
Primary Operation	BOF	CSL	County	Quarter	Partial Cut	Clear- cut	Con- ifer	Hard- woods	Total	Gross	Projects	Net
Cedar Creek A	100%	0%	Lane	1	0	20	0.8		0.8	\$440,000	\$20,000	\$420,000
Haynes Way	100%	0%	Lane	3	0	121	5.3		5.3	\$3,061,875	\$36,000	\$3,025,875
Iron Mountain	100%	0%	Lane	2	0	80	3.6		3.6	\$2,070,000	\$146,500	\$1,923,500
Iron Nelson	100%	0%	Lane	2	0	106	4.4		4.4	\$2,559,900	\$70,000	\$2,489,900
	0%	0%							0.0			\$0
	0%	0%							0.0			\$0 \$0
	0%	0%							0.0			\$0
											<b>•</b> • <b>-</b> • • • • • •	<b>A</b> = <b>A</b> = <b>A</b> ===
				Total:	0	327	14.1	0.0	14.1	\$ 8,131,775.00	\$ 272,500.00	\$7,859,275
			Coos Unit)			al Year:				01/09/2018		
Primary Operation	Fun	d %		Sale	Net A	cres	Vo	lume (MN	/IBF)		Value	
	BOF	CSL	County	Quarter	Partial Cut	Clear- cut	Con- ifer	Hard- woods	Total	Gross	Projects	Net
Ten Points South	100%	0%	Coos	2	0	26	0.7		0.7	\$236,600	\$25,000	\$211,600
				Total:	0	26	0.7	0.0	0.7	\$ 236,600.00	\$ 25,000.00	\$211,600
Alternate Operations												
By Gally	100%		Lane		0		3.1		3.1	\$1,635,375		\$1,605,375
Cram Cleanup	100%		Lane		0	_	0.7		0.7	\$360,000		\$347,000
East Greenleaf	100%		Lane		0	183	7.5		7.5	\$3,563,925	\$150,000	\$3,413,925
GM Thin	100%		Lane		142	0	1.7		1.7	\$596,400	\$55,000	\$541,400
Milk Creek	0%	100%			0		3.8		3.8	. , ,		\$1,753,150
Pontius Creek	100%		Lane		0		4.1		4.1	\$2,274,800		\$2,104,800
Roughage Final	100%	0%	Lane		0	75	2.7		2.7	\$1,417,500	\$110,000	\$1,307,500

#### **PRIMARY HARVEST OPERATIONS - FOREST RESOURCE SUMMARY**

District: Western Lane

#### Fiscal Year 2019

#### Date: 02/08/2018

Primary Harvest Operations	Unit (Optional)	Forest Health Issues <sup>1</sup>	Invasive Species	LYR/OFS Structures <sup>2</sup>	Landcape Design LYR/OFS <sup>3</sup>	Install/Replace Culverts on Fish Bearing / Perennial Streams	Harvesting within 100' of Fish Bearing Stream	Domestic Water Source	Potential Stream Habitat Improvement <sup>4</sup>	Within Aquatic Anchor	Within Terrestrial Anchor	Operating within a NSO Provincial Circle (BA Required)	Operating within a MMMA (BA Required)	Murrelet Timber Sale Screening Process Required (MM Policy 2.27)	T&E Fish Adjacent to Harvest Unit / Haul Route <sup>5</sup>	T&E Plants	Geotechnical Issues Needing Field Review	Recreation Sites	Cultural Resources	Scenic Resources	Other Resources or Issues
Cedar Creek A	1	х	х																		No BA needed
Haynes Way	1,2,&3		х						х						х		х				in SHA, non-baseline
Iron Mountain	1		х																		in SHA, non-baseline
Iron Nelson	1		х																		in SHA, non-baseline
Ten Points South	1		x						x			x			x						No BA req'd, <5 ac in outer circle with new policy provision.

This table lists Forest Resources and other issues addressed within Pre-Operations Report due to their presence within or near harvest operations

<sup>1</sup> A 'x' (in any column) indicates yes the resource or other issue occurs within or near the harvest operation and is addressed by the Pre-Operations Report

<sup>2</sup> A 'x' indicates the harvest operation contains stands that are currently in a Layered or Older Forest Stand Structure

<sup>3</sup> A 'x' indicate that the operation contains areas that have been designated for the development of complex forest stands (LYR/OFS)

<sup>4</sup> The final decision on these projects will occur during sale preparation and inconsultation with ODFW.

<sup>5</sup> This table lists harvest operations (units or log haul routes) that are adjacent to streams that are known to contain T&E fish. The Pre-Operation Report identifies whether T&E fish are present in the basin. **ALTERNATE HARVEST OPERATIONS - FOREST RESOURCE SUMMARY** 

This table lists Forest Resources	anu otn		sues	auu	11 6221		Pre-Op	erat		vehc	ntuu	e to thei	i present		or nea	IIdiv	lest 0	pera	tion	5	
Alternate Harvest Operations	Unit (Optional)	Forest Health Issues <sup>1</sup>	Invasive Species	LYR/OFS Structures <sup>2</sup>	Landcape Design LYR/OFS <sup>3</sup>	Install/Replace Culverts on Fish Bearing / Perennial Streams	Harvesting within 100' of Fish Bearing Stream	Domestic Water Source	Potential Stream Habitat Improvement <sup>4</sup>	Within Aquatic Anchor	Within Terrestrial Anchor	Operating within a NSO Provincial Circle	Operating within a MMMA (BA Required)	Murrelet Timber Sale Screening Process Required (MM Policy 2.27)	T&E Fish Adjacent to Harvest Unit / Haul Route <sup>5</sup>	T&E Plants	Geotechnical Issues Needing Field Review	Recreation Sites	Cultural Resources	Scenic Resources	Other Resources or Issues
By Gally	1	1	х									х		х	х	х			х		Not in SHA. Revised BA needed
Cram Cleanup	1		х																		
East Greenleaf	1&2		х																		in SHA, non-baseline
GM Thin	1		х																		
Milk Creek	1		х			х															
Pontius Creek	1		х																		in SHA, non-baseline
Roughage Final	1		х																		in SHA, non-baseline
$^{1}$ A 'x' (in any column) indicates yes t			41.	! .				41-		4 -				- L							

This table lists Forest Resources and other issues addressed within Pre-Operations Report due to their presence within or near harvest operations

<sup>1</sup> A 'x' (in any column) indicates yes the resource or other issue occurs within or near the harvest operation and is addressed by the Pre-Operations Report

<sup>2</sup> A 'x' indicates the harvest operation contains stands that are currently in a Layered or Older Forest Stand Structure

<sup>3</sup> A 'x' indicate that the operation contains areas that have been designated for the development of complex forest stands (LYR/OFS)

<sup>4</sup> The final decision on these projects will occur during sale preparation and inconsultation with ODFW.

<sup>5</sup> This table lists harvest operations (units or log haul routes) that are adjacent to streams that are known to contain T&E fish. The Pre-Operation Report identifies whether T&E fish are present in the basin.

District	: Western La	ane			I	Fiscal Year:	20'	19		Date: 02/0	8/2018
Primary Operations	Cons Miles	struction Cost	Impro Miles	ovement Cost		Other Projects		otal Project Costs	Gross Value of Operation	Total Cost as a percent of Gross Value	Comments
Cedar Creek A	0	\$-	0.6	\$ 20,000.00	\$	-	\$	20,000.00	\$440,000	4.5%	
Haynes Way	0	\$-	0.1	\$ 26,000.00	\$	10,000.00	\$	36,000.00	\$3,061,875	1.2%	
ron Mountain	1	\$135,000.00	0.25	\$ 10,000.00	\$	1,500.00	\$	146,500.00	\$2,070,000	7.1%	
ron Nelson	0.0	\$-	1.6	\$ 60,000.00	\$	10,000.00	\$	70,000.00	\$2,559,900	2.7%	
Ten Points South	0.0	\$ -	2.0	\$ 20,000.00	\$	5,000.00	\$	25,000.00	\$236,600	10.6%	
Fotal	1.0	\$135,000	4.6	\$136,000	)	\$26,500		\$297,500	\$8,368,375	3.6%	
Alternate Operations By Gally	0	\$-	0.2	\$ 30,000.00	\$		\$	30,000.00	\$1,635,375	1.8%	
Cram Cleanup		\$ -		\$ 12,000.00			\$	13,000.00	\$360,000		
East Greenleaf		<u>↓</u> - \$ -		\$130,000.00			\$	150,000.00	\$3,563,925		
GM Thin		\$ 44,000.00	0.3				φ \$	55,000.00	\$596,400		
Milk Creek		\$ 161,000.00	0.3		\$		φ \$	266,000.00	\$2,019,150		
		\$160,000.00			φ \$		φ \$	170,000.00	\$2,019,130		
Pontius Creek	1.2	\$ 160,000.00	-	<u> </u>	Ŧ		э \$	110,000.00	\$2,274,800		

#### FOREST ROADS SUMMARY

Operation	Const	truction	Improv	/ement	Other	Total Project	Funding	Comments
operation	Miles	Cost	Miles	Cost	Projects	Costs	Source	Commonito
		\$ -	9	S -		\$-		
		\$ -	4	<b>-</b>		\$-		
		\$ -	9	<b>)</b> -		\$-		

Total	0.0 \$	-	0.0 \$	-	0.0	\$-

District:	Western La	ne	Fiscal Year:	2018		Date:	02/15/2018	
Projects Conducted by ODF		Board of Fores	try	Comm	on School For	District		
Staff or Contractors	Acres Average			Acres Average				
Stan or Contractors	Planned	Cost*/Acre	BOF Cost	Planned	Cost*/Acre	CSL Cost	Total Acres	Total Cost
Seedling / Nursery Costs	1,190	\$127.00	\$151,130.00			\$0.00	1,190	\$151,130.00
Initial Planting	396	\$136.00	\$53,856.00			\$0.00	396	\$53,856.00
Interplanting	0	\$85.00	\$0.00			\$0.00	0	\$0.00
Underplanting	0		\$0.00			\$0.00	0	\$0.00
Tree Protection - Barriers	0		\$0.00			\$0.00	0	\$0.00
Tree Protection - Direct Control	0		\$0.00			\$0.00	0	\$0.00
Site Prep - Chemical - Aerial	0		\$0.00			\$0.00	0	\$0.00
Site Prep - Chemical - Hand	396	\$110.00	\$43,560.00			\$0.00	396	\$43,560.00
Site Prep - Broadcast Burning	0		\$0.00			\$0.00	0	\$0.00
Site Prep - Piling Burning	0		\$0.00			\$0.00	0	\$0.00
Site Prep - Mechanical	0		\$0.00			\$0.00	0	\$0.00
Release - Chemical - Aerial	0		\$0.00			\$0.00	0	\$0.00
Release - Chemical - Hand	310	\$140.00	\$43,400.00			\$0.00	310	\$43,400.00
Release - Mechanical - Hand	0		\$0.00			\$0.00	0	\$0.00
Precommercial Thinning	0		\$0.00			\$0.00	0	\$0.00
Pruning	0		\$0.00			\$0.00	0	\$0.00
Invasive Species	20	\$28.00	\$560.00			\$0.00	20	\$560.00
Road Side Spraying	40	\$28.00	\$1,120.00			\$0.00	40	\$1,120.00
Stocking Surveys	471	\$0.00	\$0.00			\$0.00	471	\$0.00
Other			\$0.00			\$0.00	0	\$0.00
Totals	2,823		\$293,626.00	0		\$0.00	2,823	\$293,626.00

#### **REFORESTATION AND YOUNG STAND MANAGEMENT SUMMARY**

\* Work to be completed by ODF staff; cost are for materials only

Projects Conducted by		Board of Fores	stry	est Lands District				
Inmates	Acres	Average		Acres	Average			
minales	Planned	Cost*/Acre	BOF Cost	Planned	Cost*/Acre	CSL Cost	Total Acres	Total Cost
Initial Planting			\$0.00			\$0.00	0	\$0.00
Interplanting			\$0.00			\$0.00	0	\$0.00
Underplanting			\$0.00			\$0.00	0	\$0.00
Tree Protection - Barriers			\$0.00			\$0.00	0	\$0.00
Tree Protection - Direct Control	190	\$35.00	\$6,650.00			\$0.00	190	\$6,650.00
Site Prep Chemical Aerial			\$0.00			\$0.00	0	\$0.00
Site Prep - Chemical - Hand			\$0.00			\$0.00	0	\$0.00
Site Prep - Broadcast Burning			\$0.00			\$0.00	0	\$0.00
Site Prep - Piling Burning			\$0.00			\$0.00	0	\$0.00
Site Prep - Mechanical			\$0.00			\$0.00	0	\$0.00
Release - Chemical - Hand			\$0.00			\$0.00	0	\$0.00
Release - Mechanical - Hand			\$0.00			\$0.00	0	\$0.00
Precommercial Thinning			\$0.00			\$0.00	0	\$0.00
Pruning			\$0.00			\$0.00	0	\$0.00
Invasive Species			\$0.00			\$0.00	0	\$0.00
Other			\$0.00			\$0.00	0	\$0.00
Totals	190		\$6,650.00	0		\$0.00	190	\$6,650.00

Grant Funded Activities		<b>Board of Fores</b>	stry	Comm	on School For	District		
	Acres	Average		Acres	Average			
Project	Planned	Cost*/Acre	Cost	Planned	Cost*/Acre	Cost	<b>Total Acres</b>	Total Cost
			\$0.00			\$0.00	0	\$0.00
			\$0.00			\$0.00	0	\$0.00
			\$0.00			\$0.00	0	\$0.00
			\$0.00			\$0.00	0	\$0.00

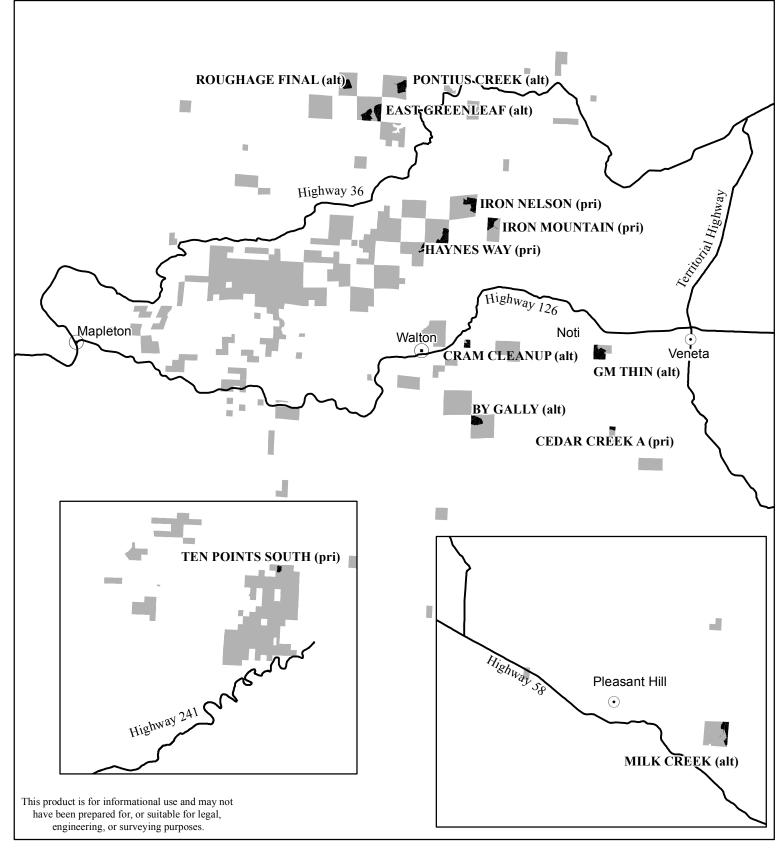
RECREATION SITE MANAGEMENT SUMMARY District: Western Lane Fiscal Year: 2019								02/15/2018
Project	Construction Cost (Funding)		Improvement Cost (Funding)		Operations/Maint. (Funding)		Total Costs	Comments
	ODF (\$)	Other (\$)	ODF (\$)	Other (\$)	ODF (\$)	Other (\$)		
Campgrounds								
None							\$0	
							\$0	
							\$0	
Designated Dispersed Campsites		_			-	_		
None							\$0	
							\$0	
							\$0	
Day Use Areas	•			•		1		
None							\$0	
							\$0	
							\$0	
Trailheads	_	-	-	_	-			
None							\$0	
							\$0	
							\$0	
Interpretive Sites								
None							\$0	
							\$0	
							\$0	
Other Operations								
							\$0	
							\$0	
							\$0	
	-	-	-	-	Distric	t Total	\$0	
					Other	r Total	\$0	
						TOTAL	\$0	

District:	Western Lane Fiscal Year: 2				2019			Date: 02/15/2018			
Project	Cor	estruction Pr	ojects	Improvement Projects Operations & Maintenance Projects Total Costs			Comments				
	Miles	ODF (\$)	Other (\$)	Miles	ODF (\$)	Other (\$)	Miles	ODF (\$)	Other (\$)		
Non-Motorized											
None										\$0	
										\$0	
										\$0	
										\$0	
										\$0	
										\$0	
										\$0	
Motorized											
None										\$0	
										\$0	
										\$0	
										\$0	
										\$0	
										\$0	
										\$0	
										\$0	
										\$0	
										\$0	
								Distric	t Total	\$0	
								Other	Total	\$0	
							ľ		TOTAL	\$0	

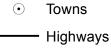
#### **RECREATION TRAIL MANAGEMENT SUMMARY**

#### **RECREATION GRANT MANAGEMENT SUMMARY**

District: Western Lane				Fiscal Year: 2019		Date : 02/15/2018																	
Grant	Status	Status	Status	Status	Status	Status	Status	Status	Status	Status	Status	Status	Status	Status	Status	Status	Award Date (actual or	Recreation Leadership	Goals/Purpose	Fun	ding	Project Total	Comments
		anticipated)	Approval		Grant (\$)	Match (\$)																	
None					\$0	\$0																	
							\$0																
							\$0																
							\$0																
							\$0																
							\$0 \$0																
							\$0 \$0																
							\$0 \$0																
			+ +		-		\$0 \$0																
							\$0 \$0																
							\$0 \$0																
							\$0 \$0																
							\$0 \$0																
							\$0																
							\$0																
							\$0																
	•	1	•		Grant	s Total	\$0																
						n Total	\$0																
					B	TOTAL	\$0 \$0																



### Legend



2019 Sales

**ODF** Ownership

#### **Appendix B** VICINITY MAP FY 2019 AOP WESTERN LANE DISTRICT

Approximate Scale 1 inch = 4 miles



Ν

### **Consultations with Other State Agencies**

This appendix summarizes the results of consultations with the Oregon Department Of Fish and Wildlife and the Oregon Department of Transportation.

The FY2019 AOP was sent to the ODFW for review. In addition, ODFW and ODF representatives collaborate on all T&E survey results that could affect timber sales identified in this AOP. ODF will discuss and resolve any comments received from ODFW prior to the auction of timber sales identified in this AOP.

Archaeologists from the Oregon Department of Transportation (ODOT) have reviewed the proposed timber harvests and road construction projects to review potential impacts to cultural resources. A potential historic railroad grade was identified near one of the proposed timber sales in this AOP. Trained field staff will explore the project area vicinity for railroad remains prior to sale layout. Appropriate cultural resource protection will occur if historic railroad remains are found within the timber sale area.

The FY2019 AOP was sent to the Coquille Tribe, Cow Creek Band of Umpqua Tribe, the Confederated Tribes of Grande Ronde, the Confederated Tribes of Siletz, and the Confederated Tribes of Coos, Lower Umpqua, and Siuslaw for review. When/if comments are received the District will discuss and resolve any concerns raised by the Tribes regarding these operations prior to the auction of these operations.

# **Public Involvement**

The Oregon Department of Forestry provided a formal 45 day public comment period for the 2019 Annual Operations Plans.

The purpose of the Public Comment Period was to provide an opportunity for the public to review the AOP's, ask questions, make recommendations, and offer comments. As a public agency, ODF strives to operate in the best interests of Oregonians. We provide opportunities for public participation to assist us in securing the greatest permanent value from state forests for all Oregonians.

Past experience has shown that public comments have the potential to improve plans, so the objective was not only to inform the public, but to receive feedback that would help to clarify the AOP's, improve their consistency with the long range FMPs and IPs, and to become aware of any new information that could affect a planned operation or improve its efficiency or effectiveness.

At the end of the public comment period, the Western Lane District received one comment via the online survey. It had no specific comments but showed support for the 2019 AOP with the check boxes selected. Also, one general comment letter from 11 fishing, conservation, and recreation groups was received that expressed general comments related to all state forests AOPs but it did not mention any specific operations in this AOP.

Public comments and the Program's responses are available upon request.

# **Pre-Operations Reports**

Pre-Operations Reports are available from the district upon request.